

### Area Proposal - Tingwall, Whiteness and Weisdale CPPTWW1- 6

Key facts Number of routes: 6 Total distance:23km Total population:1722

## CPPTWW01: Tingwall Loch

Difficulty: moderate Surface: grass. Attraction: very popular fishing loch and golf course Designations: SSSI

## CPPTWW02: Loch of Hellister

Whi

Difficulty: easy to moderate Surface: slightly bumpy grass surface that is prone to getting boggy in winter months Attraction: popular community route, fishing and model boat sailing

**CPPTWW03:** Burn of Tactigill to Scord Difficulty: moderate to challenging Surface: tarred track then heather and grass Attraction: geology and birds

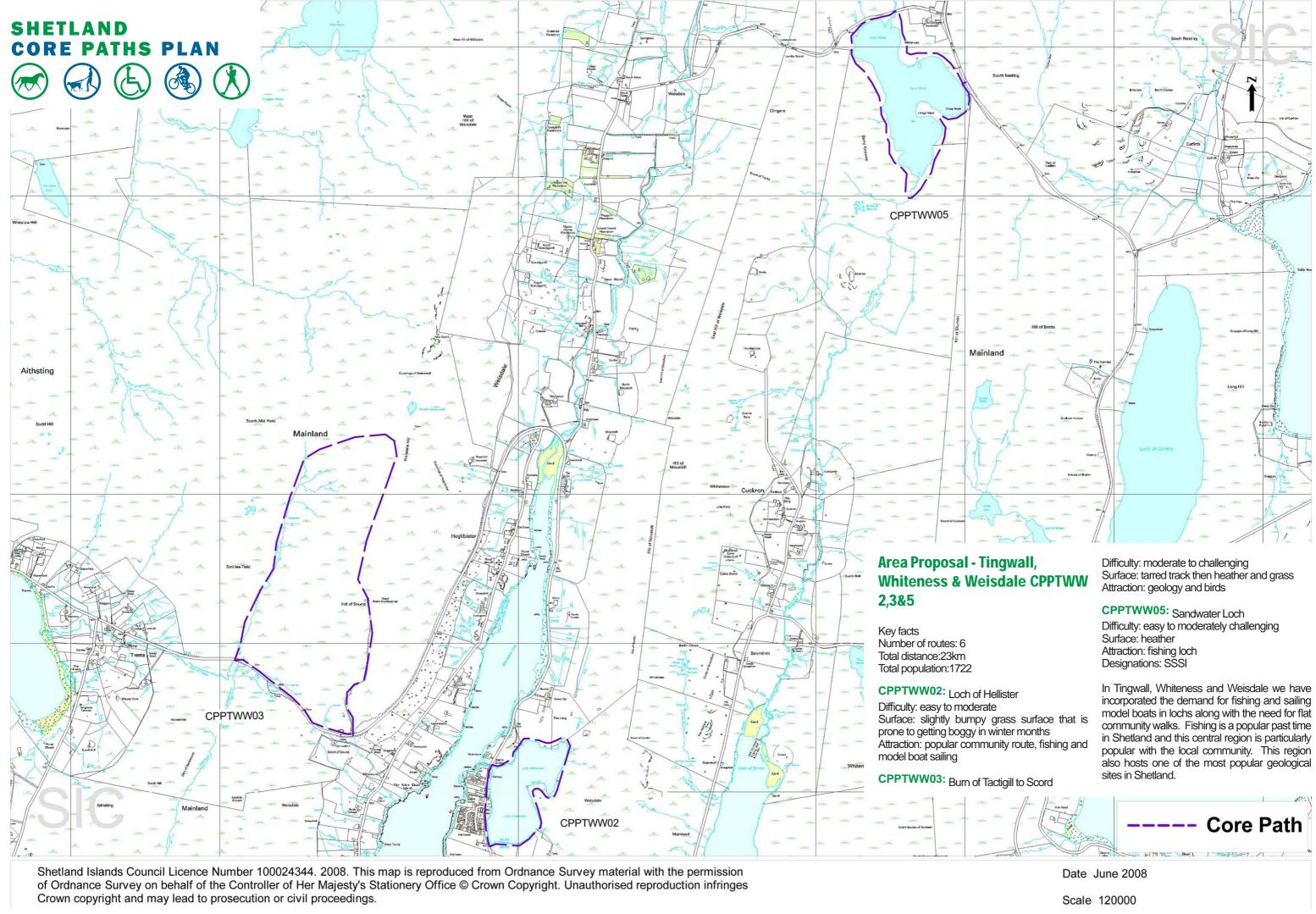
**CPPTWW04:** Binna Ness Difficulty: challenging Surface: steep route with think heather surface Attraction: popular scenic coastal route Designations: NSA

**CPPTWW05:** Sandwater Loch Difficulty: easy to moderately challenging Surface: heather Attraction: fishing loch Designations: SSSI

In Tingwall, Whiteness and Weisdale we have incorporated the demand for fishing and sailing model boats in lochs along with the need for flat community walks. Fishing is a popular pastime in Shetland and this central region is particularly popular with the local community. This region also hosts one of the most popular geological sites in Shetland.

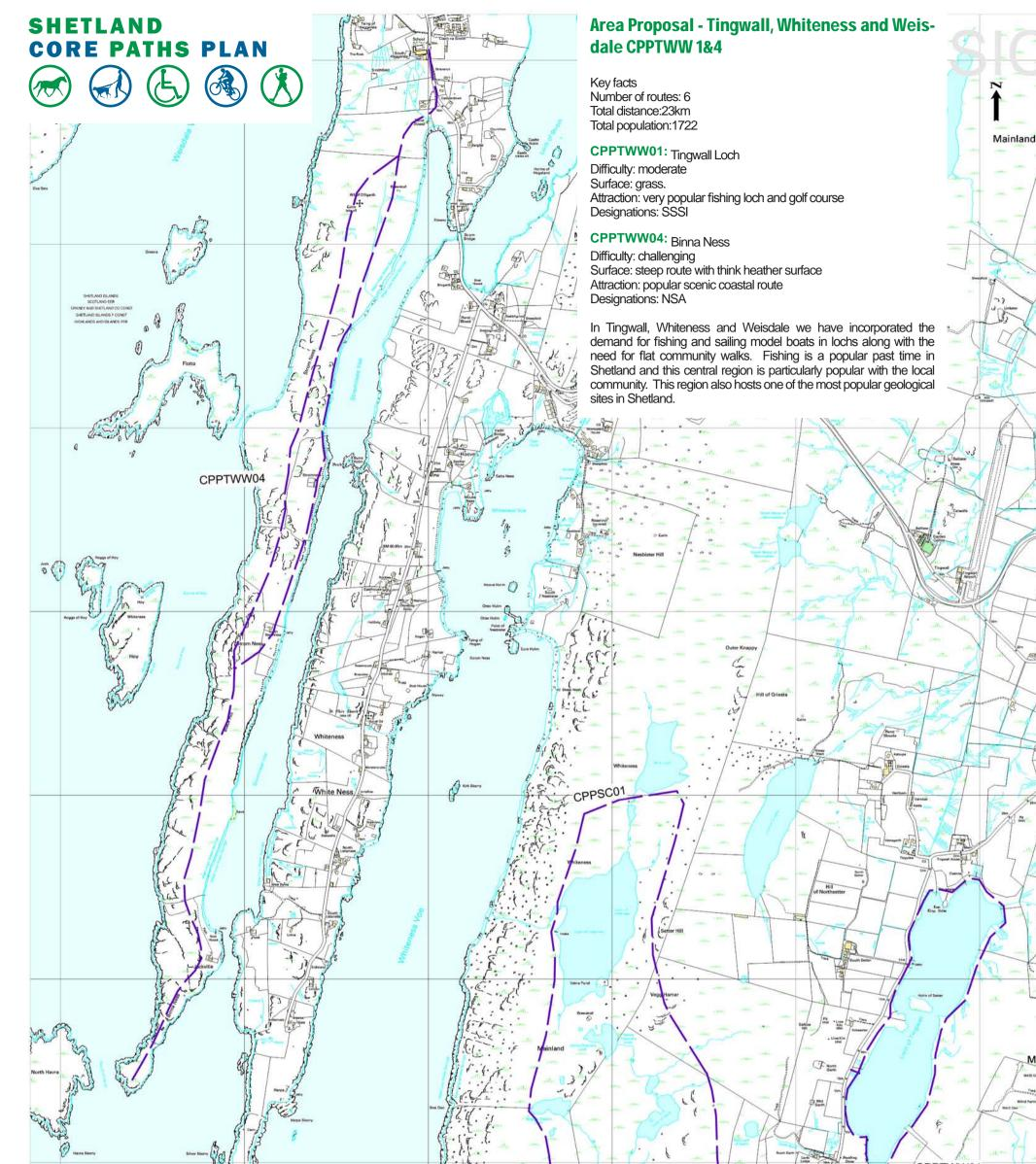


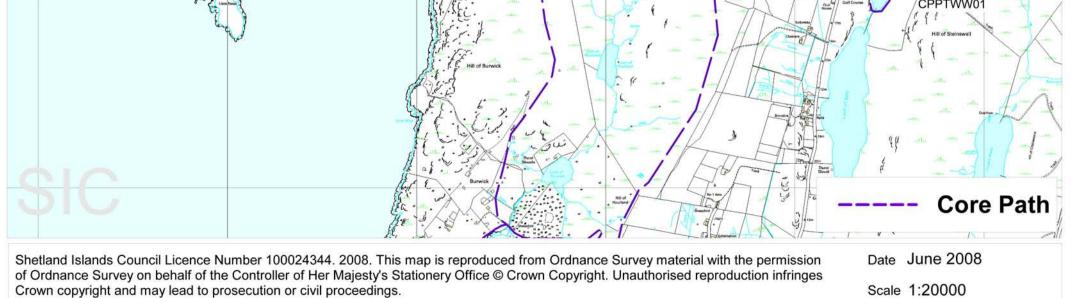
of Ordnance Survey on behalf of the Controller of Her Majesty's Stationery Office © Crown Copyright. Unauthorised reproduction infringes Crown copyright and may lead to prosecution or civil proceedings. Date June 2008 Scale 1:35000



# **TINGWALL, WHITENESS & WEISDALE**

47





Mainla

17